
















# CONTENT

SKI PARADISE IIN THE DOLOMITES	Э
HIKING TOURS AND SLEDDING	9
THE MOST BEAUTIFUL WINTER HIKES	12
LAKES	13
let's go for a hike - snowshoeing & ski touring	14
ALPINE GUIDES	16
CROSS COUNTRY SKIING	17
ICE SCATING & DOLOMITES.LIGHT.ZOO	18

olang, village for families	19
MORE ACTIVITIES	20
SÜDTIROL GUEST PASS	23
WINTERHIGHLIGHTS	25
EVENTS	28
NATALIS	30
GENERAL INFORMATION	31
INFORMATION FROM A-Z	35
CHRISTMAS MARKTES IN SOUTH TYROL	37
preview summer	38



# DO YOU FEEL LIKE ...

... Winter holidays, exclusive skiing fun, adventure and relax for young and old? Then our family-friendly village Olang, the number one for active holiday in South Tyrol, is the right place for you!


Enjoy Kronplatz, best ski area in the Alps, with its 120 kilometres of slopes, pleasant snowshoe hikes through the magnificent landscape of the Dolomites (UNESCO World Heritage), rapid toboggan rides, the funny Kids-Area-Panorama or simply a good meal based on traditional or international dishes in front of an open fire of the cosy, typical huts...

Olang offers everything you could possibly desire for a perfect winter holiday!

Being active with your own, having a wonderful winter together: Olang is a paradise for everybody who looks for adventure and relax in the heart of the fantastic South Tyrolean mountain landscape.

# OLANG.

number one for active holiday in South Tyrol





# SKI PARADISE IN THE DOLOMITES

The access to the **ski area Kronplatz** is very comfortable from Olang. In winter the BEST SKI RESORT 2018, the Kronplatz ski area, takes centre stage.


Ski guests of Olang can use the ski bus to reach every 20 minutes the ski lift facilities. The cable car goes directly up to the top of the Kronplatz on 2275 m, where you can enjoy a beautiful panorama. Over 119 kilometers of slopes promise an unforgettable ski holiday.

As part of the **Dolomiti Superski area** all lift facilities of the Kronplatz can be used with one ski pass. At the same time having the Dolomiti

Superski-pass the facilities of the surrounded areas are also included. For example the ski area Three Peaks or the round tour Sellaronda.

The Kronplatz and the Erta slope will again be dominated by the Audi FIS Ski World Cup in 2024 (30.01.2024). After the very successful races in the last few years, the international ski federation decided to award another women's world cup race to the Kronplatz.

> Find out more about the Kronplatz on the following Website: www.kronplatz.com







119 kilometers of slopes



**32** Lifts



40 Alpine huts



500 m long lines at the snow park



2275 a. s. l.



#### ALL ABOARD, PLEASE!

Our ski buses conveniently take you to the ski lifts or the train station. This saves nerves and also the nature.

Here you can find the ski bus schedule: www.olang.com/skibus

#### SKIING MADE FASYI

Whether young or old, it's never too late to learn how to ski. Our certified ski instructors will help you to make the right turns.

You can find an overview of ski schools on page 34.

#### THE RIGHT EQUIPMENT!

Travel light and without a lot of luggage on your vacation or try something new.

Our ski rental shops and sports stores will equip you with the right gear.

You can find an overview of rental locations and stores on page 34.



# **SAFETY FIRST!**

#### RESPECT

Behave in a way that does not endanger

#### **DRIVING STYLE**

Adapt your driving style to your terrain, snow and weather.

#### TRACK CHOICE

your route in a way that doesn't endanger

#### **OVERTAKING**

Overtaking is allowed, but provide right has the right of way!

#### **ENTRANCE AND STARTING**

Before entering or starting make sure to check uphill and downhill.

#### STOPPING AND ASCENDING

only allowed in emergency situations and only on the side of the slopes.

#### **RESPECT SIGNS**

Pay attention to signs indicating warnings,

#### ASSISTANCE AND IDENTIFICATION

In case of accidents, everyone is obligated to provide assistance.

Anyone, whether a witness or participant personal informations.

#### SAFE DISTANCE

from the side of the slope.

#### HELMET REQUIREMENT

It is obligatory to wear a helmet until the age of 18.



# HIKING TOURS AND SLEDDING

# MUT PATH

- → Fire station Geiselsberg
- 1) Niederegger hut

↔ 0.9 km - 3 25 minutes - \$ 100 m

- 2) Niederegger hut Oberegger hut
  - ↔ 1 km 3 30 minutes \$ 90 m
- 3) Oberegger hut Lorenzi hut

⇒ 1.1 km - <sup>®</sup> 30 minutes - <sup>®</sup> 110 m

# GASTHOF BAD BERGFALL -MARCHNERHÜTTE - OBEREGGER ALM

- → Parking area Kronplatz Gassl
- ③ 3½ h
- \$ 550 m
- X Gasthof Bad Bergfall, Marchnerhütte, Obereggeralm

You start from the parking area in direction Gasthof Bad Bergfall and follow the path nr. 4 until you cross the street (Furkelstraße). Then you go down the street until the lift Marchner and directly behind the lift starts the path 4a to the Oberegger Alm.

# 5 FROM THE ANGERERALM TO THE **LANZWIESENALM**

- → Parking area Lipper Saw, Oberolang
- (3) 21/2 h
- \$ 700 m
- X NO possibility of tavern

You follow the waymark 6a, first you arrive to the Angereralm and if you go on the path 6a you attain to the Lanzwiesenalm. Alternative possibility to return: forest road nr. 7.







### SLEDGE RUN BRUNSTALM

- → Parking area Lipper Saw, Oberolang
- ( 21/2 h
- **\$** 700 m
- × NO possibility of tavern

Frist you follow the waymark 20, then you go on right on the way 20b.

#### 🧐 🗐 🚺 STEINZGER ALM

- → Parking area Centre of Biathlon at the Lake of Antholz
- .50 minutes
- \$ 2.50 m
- X Steinzaer Alm

Take the street till the end of the lake, and then follow the sledge run on your right and you will arrive at the alpine refuge.

### 😘 😘 😘 STALLER SATTEL

- → Parking area Centre of Biathlon at the Lake of Antholz
- (a) 11/2 h
- \$ 400 m
- × Bergaasthof Obersee

Take the street till the end of the lake, and then follow the sledge run on your left.

# 1 M IS HOFSTATT ALM

- → Walderhöfe (farm) at Antholz Niedertal
- 30 minutes
- \$ 250 m
- X Hofstatt Alm

If you follow the beautiful winter path you will arrive in 30 minutes at the Hofstatt Alm

# 

- → Oberwielenbach
- 1 h
- \$ 300 m
- × Lercheralm

Follow the sledge run till the hut on path nr. 1.

#### MAIDENBERG

- → Stefansdorf, St. Lorenzen
- 3 1 h
- \$ 2.50 m
- X Gasthof Haidenberg

You start from the parking area and go on the asphalt street nr. 4 to the alpine restaurant Haidenberg.

# 🧐 🧓 ધ 😘 PERTINGER ALM

- → Parking area Pertingeralm at Terenten
- 1 h
- \$ 280 m
- × Pertinger Alm

Follow the sledge run through the forest nr. 5 and at 1.850 m a.s.l. you find the alpine refuge Pertinger Alm.

# 😘 🥽 🚮 🔝 TAISTNER ALM

- → Mudlerhof (Alpine refuge) at Taisten
- ③ 1½ h
- \$ 400 m
- X Taistner Alm

The sledge run starts from the parking area with the number 38A. (on request possible to toboggan at night).

# SCHTALM

- → Talschlusshütte St. Magdalena, Gsiesertal
- 1 h
- \$ 400 m
- X Aschtalm, Talschlusshütte Gsies

Follow the waymark 10 in direction Aschtalm. Going parallel to the ski lift you cross the street and follow the signs into the wood until you reach the alpine refuge.

# 😘 📁 ધ 😘 KRADORFERALM

- → Talschlusshütte St. Magdalena, Gsiesertal
- (3) 1 h
- \$ 450 m
- × Kradorferalm

At the end of the Valley Gsiesertal you go straight ahead on into the Valley Pidig, follow









the signs of path nr. 49. After one hour you reach the Kradorferalm

# 😘 🕯 ધ UWALDALM

- → Talschlusshütte St. Magdalena, Gsiesertal
- (a) 13/4 h
- \$ 600 m
- X Uwaldalm

Starting at the end of the Valley on the right sight you follow the signs of path nr. 12.

# S WINTER HIKE TO THE PLÄTZWIESE

- → Brückele/Pragsertal
- 3 2 h
- \$ 500 m
- X Alpengasthof Plätzwiese, Dürrensteinhütte

Starting at Brückele you have to use the path nr. 37. Through the wood you sometimes have to cross the street but going on the waymark 37 you reach directly the Alpengasthof Plätzwiese.

#### WINTER HIKE TO THE NEMESALM

- → Kreuzbergpass/Passo Croci near Sexten
- 4.5 minutes
- **\$** 230 m
- X Nemesalm, Coltrondohütte

Use the path nr. 131 from the parking area at the Kreuzbergpass until you reach the Nemesalm. From there you use the path 156 until you come to the Coltrondohütte. Back to the starting point on the path nr. 149.

# 🔼 👊 ધ 😘 DREISCHUSTERHÜTTE

- → Parking area at the beginning of the Innerfeldtal/Val Campo di Dentro in direction Sexten
- (11/2 h
- \$ 280 m
- × Dreischusterhütte

From the paring area you see the signs in direction Dreischusterhütte. Follow the way about 5 beautiful kilometers and you reach the alpine refuge.

# Market Service Service Market Service **DOLOMITES**

- → Parking area at the Berggasthof Pederü/ St. Viail
- ③ 3 h
- **\$** 700 m
- X Faneshütte, Lavarella Hütte, Berggasthof Pederü

Use the sledding run to climb up to the Faneshütte. If you want you can reach within 20 minutes the little lakes Limo

# 🧐 🚺 SLEDDING RUN ROTWAND

- → parking area Rotwand in Sexten
- X Rotwandwiesenhütte

### SLEDDING RUN HAUNOLD

- → Cable car Haunold/Baranci in Innichen
- × Haunold Hütte

# 5 TOBOGGAN AT WEISSENBACH IN THE TAUFERER VALLEY

- → Weißenbach in the Ahrntal
- (3) 11/2 h
- \$ 433 m
- × Pircheralm, Marxeggeralm, Innerhoferalm

You start from the sports area at the end of the village. After 50 minutes by foot you arrive at the Innerhofer Alm (1743 m), you go on and after 20 minutes you achieve to the Marxegger Alm (1761 m) and last but not least you can visit the Pircher Alm (1810 m).

# 🧐 🕼 🔝 KNUTTENALM

- → Parking area Rein in Taufers
- (a) 1 h
- × Knuttenalm

Follow the path nr. 9 through the beautiful winter landscape.







# THE MOST BEAUTIFUL WINTER HIKES

- SEEFELDER 1
- → Cemetery Oberolang
- <sup>3</sup> ½ h ↔ 1,7 km
- OBEROLANG WELSBERG 2
- → Cemetery Oberolang Welsberg
- (3) 1 ½ h ↔ 5,6 km ↑ 60 m ↓ 80 m
- SALLA 3
- → Oberolang
- SLOOP OBEROLANG
- → Pavilion
- <sup>3</sup>√<sub>4</sub> h ↔ 2,4 km ↑ 70 m ↓ 90 m
- S MILL PATH 5
- → Restaurant Panorama
- ③ 25 minutes ↔ 1,5 km ↑ 30 m ↓ 10 m
- **GASSL**
- → Voppichl/Oberolang
- ③ 25 minutes ↔ 1 km ↑ 40 m

- 🧐 PANORAMA PATH 🕖
- → Restaurant Panorama
- 1 h 
   2,8 km 
   20 m 
   480 m
- STONE TRAIL 8
- → Niederolang playground
- 😕 HUT PATH 🕖
- → Fire station Geiselsberg
- 2) Niederegger hut Oberegger hut
  - ↔ 1 km 3 30 minutes \$ 90 m
- 3) Oberegger hut Lorenzi hut
  - ↔ 1,1 km 3 30 minutes \$ 110 m
- PRACKENDORF 10

↑ Ascent

- → Hotel Hubertus
- (a) 13/4 h ↔ 4.5 km \$\psi\$ 530 m



# **LAKES**

# WINTER HIKE AROUND THE LAKE ANTHOLZER SEE

- → Biathlon Centre in Antholz
- ③ 1 h
- × Huberalm, Restaurant Biathlon Inn, Restaurant Platzl am See

Use the path around the lake.

# WINTER HIKE AROUND THE LAKE PRAGSER WILDSEE

- → Gasthof Pragser Wildsee
- (i) 1 h
- × Gasthof Pragser Wildsee

Use the path around the lake.

# WINTER HIKE AROUND THE LAKE TOBLACHER SEE

- → Parking area Toblacher See
- ③ 1½ h
- × Camping Toblacher See Use the path around the lake.





# LET'S GO FOR A HIKE -**SNOWSHOEING & SKI TOURING**

# BAD BERGFALL - KRONPLATZ

- ③ 3 h
- ↔ 3.1 km
- ↑ 250 m
- **↓** .50 m
- **■■** 32, 3, 4A

# DEUTSCHWEG

- → Voppichl/Oberolang
- ③ 2½ h
- ⇔ 5 km
- \$ 6.50 m
- **II** 7



# ROUND PATH ANGERER HUT

- → Restaurant Panorama
- (a) 23/4 h
- ⇔ 6 km
- ↑ 310 m
- **J** 310 m

#### BRUNST

- → Restaurant Panorama
- ③ 3½ h
- ↔ 6.7 km
- **\$** 770 m



# **50** SNOWSHOEING TO THE **MOUNTAIN STRUDELKOPF (2307 M)**

- → Plätzwiese/Prags
- 3 2 h
- **\$** 315 m
- X Alpine refuge Plätzwiese, Dürrensteinhütte

First you go to the alpine refuge Plätzwiese, and then you go to the Dürrensteinhütte. On the left side starts the path 34 which goes to the Strudelkopf.





# **50 SNOWSHOEING TO THE** MOUNTAIN SAMBOCK (2396 M)

- → Gasthaus Kofler am Kofl in Pfalzen
- (a) 2 h
- \$ 909 m
- X Gasthaus Kofler am Kofl

Follow the waymark 66 and you will arrive on the top.

# **50** 50 FROM THE MOUNTAIN LUTTERKOPF (2145 M) TO THE **MOUNTAIN DURRAKOPF (2275 M)**

- → Gasthaus Mudler/Taisten
- ③ 4½ h
- **\$** 730 m
- X Taistner Vorderalm, Mudlerhof

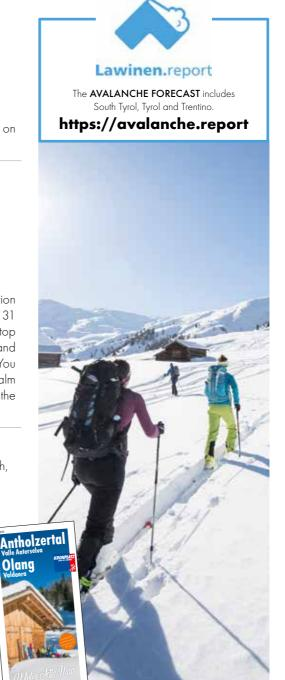
First of all you follow the street in direction Lutterkopf. After 500 m you will see the path 31 which leads you to the Lutterkopf. From the top you will just see the top of the Durrakopf and you go straight ahead on the same path. You return to the mountain but Taistner Vorderalm and from there you can sledge back to the parking area.

# Marie Marie (1998) (

- → Parking area at Platten/Oberwielenbach, Percha
- ③ 2½-3 h
- \$ 880 m
- × Pyramidencafè

You follow the path in direction of the Earth Pyramids. After 20 minutes you turn left on the path 16A, you will arrive at the Gönneralm and you follow the traces near the fence till the top.



















# **ALPINE GUIDES**

Olang is located in the middle of the Dolomites and offers a huge possibility of different hiking tours. Together with our mountain guides you can explore hided sides of the mountains and also in winter our guides show you the beautiful nature that surrounds Olang.



MANUEL BAUMGARTNER

Alpine Guide P+39 347 931 96 78 info@dolotool.com www.dolotool.com

"I had the pleasure to grow up in an area like ours within the nicest mountains all over the world. Doing a lot of hiking tours in South Tyrol and out of our borders I found my passion for the mountains

I would be glad to accompany you as an alpine guide and show you the mountains from another perspective."



#### TONI OBOJES

Alpine Guide P+39 348 826 62 10 toni@obojes.it www.friends-of-dolomites.com

"Already at the age of 6 I climbed Mount Paterno in the Dolomites of Sesto. Once I've learned how to be Alpine Guide, nothing could stop me and together with friends I headed on adventures in the Dolomites, the entire Alpine arch and later on also in different mountains of our planet.

Throughout the years, I was able to gain a lot of experiences, which I am now happy to pass on to all of you."



# **CROSS COUNTRY SKIING**

#### ANTHOLZER VALLEY BIATHLON CENTRE

You can find more than 42 kilometers of cross country tracks in the Antholzer Valley.

We recommend:

# SLOPE "VALLEY" OBERRASEN / **BAD SALOMONSBRUNN**

- → Parking area in the town centre of Oberrasen
- ↔ 5,4 km
- Bad Salomonsbrunn/Antholz Niedertal (possibility of tavern)

# CIRCUIT "BÄRENLOIPE" IN THE BIATHLON CENTRE

- → Biathlon Centre
- ↔ 4.7 km
- X Alpine refuge Huberalm, BiathlonInn

Visit the Biathlon Centre of Antholz if you are looking for easy and hard slopes. You will find tracks for each level of difficulty. Use one of the rentals in the Biathlon Centre if you need the best equipment and start directly on the tracks. Who knows maybe you meet a famous athlete?

### CROSS COUNTRY PARADISE IN THE GSIESERTAL VALLEY

On the sunny tracks of the Gsiesertal Valley you can enjoy about 42 kilometers of best prepared slopes. Starting at the end of the valley in the town S. Maddalena you can skate until the town Welsberg, where you can reach the continuing tracks to Dobbiaco.

# "NORDIC ARENA"-CROSS COUNTRY CENTRE IN TOBLACH

As destination of different international races the cross country centre in Toblach is famous also outside the boarders of South Tyrol. Over 120 km of tracks were daily prepared and offer the best conditions for cross country ski lovers. Enjoy the impressive tracks within the UNESCO World Heritage





# DOLOMITES. LIGHT.ZOO

At the Kids Area Panorama in Oberolang you will find a big ice rink with the possibility to play hockey or just skate on the ice.

Opening hours: 10 a.m. - 10 p.m. Ice skate rent: directly on site

#### OTHER ICE RINKS:

- Gasslice rink
- Ice rink Niederolang

### ICE RINKS OUT OF OLANG WITH ARTIFICIAL ICE

- Artificial ice rink Parco Prenniger in Welsberg
- Intercable Arena Bruneck (not always open for pubblic)

12 Corten steles, realized by local craftsmen, in the shape of the mountain peaks of our Dolomites create an interactive course and make the wildlife of the Fanes-Sennes-Braies Nature Park come alive in a very special way.

A foray through the animal world of the Fanes-Sennes-Prags Nature Park for young and old.

Join in! Find the solution word and receive a small gift at the Tourist Office Olang.

Crossword puzzle available at the Tourist Office Olang.







In the wintertime fun in the snow is the order of the day. At the edge of the woods, between Mitterolang und Niederolang, are found three Magic Carpets: this is the Kids Area Panorama where a children's ski slope, a sledding slope, and an inner tubing fun course offer abundant possibilities for gliding, sliding, and whizzing down the hill.

In addition to the sport on the snow you can use one of our ice rinks in Oberolang und Niederolang. If you prefer doing something else than sport activities you could do an easy family hike through the panoramic points of Olang.

Take part also of our weekly winter program which is offered with the SÜDTIROL GUEST PASS. Do you prefer a horse drawn carriage ride or a torchlight hike?

Bookable online at www.olang.com or directly at the Tourist Info Olana.



#### WEEKLY WINTER PROGRAM



Family winter hike



Horse drawn carriage ride



Torchlight hike



Snow tubing by night



Cross-country ski trial course



# **MORE ACTIVITIES**

# **KIDS & FAMILY**

#### **BOULDER HALL**

Bahnhofstraße 14, Mitterolang

Tourist Info P +39 0474 496 277

#### **CRONI WORLD**

Kids entertainment on the top of Kronplatz P +39 0474 592 091 www.kronschool.com

#### RIDING FARM THARERWIRT

Brechelweg 6, Mitterolang P+39 348 473 14 92 www.tharerwirt.com

#### RIDING FARM TOLDERHOF

Wiesenweg 15, Oberolang P+39 0474 498 451 P+39 342 068 68 93 www.hotelpost-tolderhof.com

### TUBING PARK - KIDS AREA PANORAMA

Rodelbahnweg 3, Oberolang P+39 345 538 39 30 www.kronschool.com

#### WILD PARK GUSTAV MAHLER

Gustav Mahler Stube3 / Altschluderbach, Toblach P+39 0474 972 347

# **ACTION & ADVENTURE**

#### BIATHLON

Shoot with a small bore rifle Obertalerstraße 33. Rasen Antholz P +39 0474 492 446

www.langlauf-antholz.it/biathlon

#### CABLE CAR OLANG

Kronplatz - Gassl 23, Geiselsberg P +39 0474 592 035

#### CLIMBING CENTRE BRUNECK

Josef Ferrari Straße 36, Bruneck P +39 0474 055 005 www heliks it

#### CRON4

Indoor swimmingpool & sauna Im Gelände 26, Reischach P +39 0474 410 473 www.cron4 it

# **ISSINGER WEIHER (LAKE)**

Ice rink

Weiherplatz 2, Issing P +39 0474 565 684 www.issingerweiher.it

#### **TANDEMFLIGHTS**

Tandemflights Kronplatz P +39 348 709 49 15 www.tandemflights-kronplatz.com

Kronfly Tandem Headquarter P+39 340 006 93 99 www.kronfly.it

# **CULTURE & SIGHTSEEING**

#### **CASTLE TAUFERS**

Burg-Taufers-Weg 4, Sand in Taufers P +39 0474 678 053 www.burgeninstitut.com

#### CHEESE FACTORY DREI ZINNEN

Pustertaler Straße 3c, Toblach P+39 0474 971 300 www.3zinnen.it

#### DOLOMYTHOS

Museum of Dolomites Rainerstraße 11. Innichen P +39 0474 913 462 www.dolomythos.com

#### HERBS FARM BERGILA

Weiher Platz 8, Issing P +39 0474 565 373 www.bergila.com

#### HERBS FARM HAUSER

Wielenberg 20, Percha P +39 0474 401 092 www.kraeuterhof.it

#### LUMEN

Museum of mountain photography Top of Kronplatz www.lumenmuseum.it

#### MARANATHA

Museum of popular art and crips Weißenbachstraße 17, Luttach P +39 0474 671 682 www.krippenmuseum.com

#### MMM CORONES

Museum dedicated to traditional mountaineering

Top of Kronplatz

P +39 0474 551 500

www.messner-mountain-museum.it

#### MMM RIPA BRUNECK

Mountain people

Schlossweg 2, Bruneck

P +39 0474 410 220

www.messner-mountain-museum.it

# MUSEUM LADIN: CIASTEL DE TOR

Ladins museum

Strada Tor 65, St. Martin in Thurn

P+39 0474 524 020

www.museumladin.it

### MUSEUM MANSIO SEBATUM

Museum of roman habitation

1. Renzler Straße 9, St. Lorenzen

P +39 0474 474 092

www.mansio-sebatum.it

#### MUSEUM OF MINERALS KIRCHLER

St. Johann 3, Ahrntal

P +39 0474 652 145

www.mineralienmuseum.com

www.museo-mineralogico.it

# PLÄTZWIESE / PRATO PIAZZA

High Plateau

Until 10.00 a.m. possible going up by car then by shuttle

#### SALT CAVE BRIXEN

Plosestraße 10C, Brixen P +39 0472 672 070 www.salzgrottebrixen.net

#### STONE TRAIL

Stones from Südtirol

Erlenweg, Niederolang

P+39 0474 496 277

www.olang.com

#### SULFUR BATH BAD BERGFALL

Bad Bergfallweg 5, Geiselsberg P +39 0474 592 084 www.badbergfall.com







# SÜDTIROL GUEST PASS

If you book your holiday in a member exercise of the Tourist Info Olang you will get the SÜD-TIROL GUEST PASS. Ask your accommodation for the membership of the Tourist Info Olang and get the guest card with several benefits for free at arrival

With the SÜDTIROL GUEST PASS all the public transport in South Tyrol is included (public buses, city buses, regional trains, as well as the following cablecars: Meransen, Jenesien, Ritten, Mendel and the Ritten train).

# WITH THE SÜDTIROL GUEST PASS YOU HAVE THE FOLLOWING INCLUDED REDUCTIONS:

#### free

Free use of the ski busses and all the public transport in South Tyrol

**Reduction** on magic carpet (Kids Area Panorama)

**Reduction** on our weekly program (next page)

free Free WIFI at the Tourist Info Olang

free Ice rink in the Kids Area & ice skates

 reduction for tandem flights with paraglider "Tandemflights" and "Kronfly" at Kronplatz

# TERMS AND CONDITIONS SÜDTIROL GUEST PASS:

- Name and surname and the length of stay has to be written on the guest card.
- The guest card may not be transferred and is
- The guest card is valid for 7 days after first validation. Guests who are staying longer than seven days will receive a second card.
- The guest card has to be validated on every bus ride or before entering any train.
- Exempt from the SÜDTIROL GUEST PASS is the use of long-distance trains (Intercity, Eurocity, Euronight, Eurostar)
- the transportation of bicycles, dogs and other pets (needs an appropriate ticket)
- Nightliner

#### Timetable information:

www.suedtirolmobil.info/en

# **WEEKLY PROGRAM WINTER**

	202	23/24	TIME	WHITOUT	WITH COMMITTEE AND ASSESSMENT OF THE PROPERTY
			IIME	WHIIOUI	A Main Jun Septemb
DAILY	18.12.2023 - 24.03.202 <b>Ski lessons on request</b> Meeting point: Kids Are	24 <b>**</b> a Panorama, Oberolang	by appointment	on request	on request
MONDAY	18.12.2023 - 18.03.2024  Torchlight hike*  Meeting point: Tourist Info Olang		9 p.m 10 p.m.	€ 10,00 adults € 5,00 children	€ 0,00
	Owl demonstration Meeting point: Park	18.12.2023 + 08.01.2024-29.01.2024	3 p.m5 p.m.	€ 0,00	€ 0,00
	Mitterolang	05.02.2024-19.02.2024	4 p.m6 p.m.		
	19.12.2023 - 19.03.202 Snowshoe hike - include Meeting point: Skischoo	ed equipment*	9.30 a.m 12 noon	€ 30,00	€ 0,00
TUESDAY	05.12.2023 - 19.03.2024**  Trial lesson with the E-Fatbike*  Meeting point: Rent and Go, Gassl		3 p.m4 p.m. 4 p.m5 p.m.	€ 25,00	€ 15,00
	Horse drawn carriage ride* Meeting point: Tourist Info Olang	05.12.2023 - 16.01.2024	2 p.m4 p.m. 20 minutes each ride	€ 10,00 Children under 14 € 5,00	€ 5,00 Children under 14 free
		23.01.2024-19.03.2024	3 p.m. – 5 p.m. 20 minutes each ride		
WEDNESDAY	13.12.2023 - 13.03.202			€ 100,00	€ 80,00
	Guided ski-tour (alpine-ski-touring)* Meeting point: Tourist Info Olang		8.30 a.m4 p.m.	without equipment	
	20.12.2023 - 20.03.20 <b>Snow Tubing by night</b> Meeting point: Kids Are	24 <b>**</b> a Panorama, Oberolang	5 p.m7 p.m.	€ 5,00	€ 0,00
	14.12.2023 - 29.02.202	24** HIGHLIGHT		€ 60,00	€ 35,00
THUSDAY	Adventure day in the UNESCO World Heritage* Meeting point: Tourist Info Olang		8 a.m4 p.m.	extra ca. 25 € for the ride by the snowmobile	
	07.12.2023-04.04.202 Snowshoe hike in the Asurrounding* Meeting point: Tourist In	Antholzertal and	9 a.m3.30 p.m.	€ 35,00	€ 18,00
FRIDAY	15.12.2023-08.03.2024** (cancelled on 29.12.2023 + 05.01.2024)  Guided Ski-Safari Sellaronda* Meeting point: Tourist Info Olang			€ 60,00	€ 40,00
			8 a.m4 p.m.	+ additional costs for ski pass ALSO APPLIES TO ANTHOLZERTAL, BRUNECK, GSIESERTAL	
	08.12. + 29.12.2023  Owl demonstration (or Meeting point: Park Mitt		3 p.m5 p.m.	€ 0,00	€ 0,00

<sup>\*</sup> registration necessary in the Tourist Office Olang

CANCELLATION: We kindly ask you to cancel at least 24 hours before the start of the event. For cancellations after this time,  $\in$  5,00 will be charged as cancellation penalty.

<sup>\*\*</sup> the period can vary according to snow situation



# ADVENTURE DAY AT MISURINA - MONTE PIANA

With the mountain guide Manuel you drive into the Höhlensteintal until you arrive at the parking area before the Lake of Misurina.

By snowmobile you ride above to the Alpine hut Rifugio Bosi. From there you start with the snowshoes to the Monte Piana to reach the Open Air Museum of the First World War. After our historic circuit hike you return to the Rifugio Bosi.

It expect you the  $5\ \rm km$  long sledging run slope among the UNESCO World Heritage with a stunning view to the most popular peaks of the

Dolomites, like the Drei Zinnen of Lavaredo, Monte Cristallo, the Tofana peaks and many others.

# A spectacular adventure for the whole family!

(for children aged 8 years and older)

Individual tours bookable directly with Manuel: P+39 347 931 96 78

Information under www.olang.com/top-dolomites



# **GUIDED SKI SAFARI SELLARONDA**

Our ski instructors will show you the probably most beautiful and impressive ski circuit in South Tyrol, the Sellaronda. We will take the shuttle to Corvara in Val Badia, the starting point of our eventful day.

On skis we will circle the whole Sella massif and explore the Dolomites UNESCO World Heritage in its full winter splendour.

We will immerse ourselves in the breathtaking winter landscape in the middle of pointed rocky peaks and on our way, we will cross 4 different valleys: Val Gardena, Alta Badia, Arabba and Fassa

After numerous ascents with various lifts and 26 km of spectacular descents with a magnificent view to the most famous Dolomite peaks, we will return to Corvara.

Information under www.olang.com/top-dolomites



# **NIGHT EVENTS**

### **NIGHT SKIING**

on the slope "Haunold/ Baranci", Innichen from 7.00 - 10.00 p.m.

#### NIGHT SKIING

#### & MOONLIGHT SLEDDING

on the slope "Cianross", St. Vigil from 8.00-10.00 p.m.

#### **NIGHT SKIING**

#### & MOONLIGHT SLEDDING

on the slopre "Korer" in Reischach from 7.30 - 10.00 p.m.

#### **NIGHT SLEDDING**

in the Ski Area Klausberg in the Ahrntal Valley from 7.30 - 10.00 p.m.



#### SNOWTUBING BY NIGHT

in the Kids Area, Oberolang from 5.00-7.00 p.m.



# SKI TOURING EVENING

in the Ski Area Klausberg in the Ahrntal Valley from 6.00 - 12.00 p.m.

#### **NIGHT SKIING**

#### & MOONLIGHT SLEDDING

on the slopre "Korer" in Reischach from 7.30 - 10.00 p.m.

#### **NIGHT SKIING**

#### & MOONLIGHT SLEDDING

on the slope "Cianross", St. Vigil from 8.00-10.00 p.m.



#### **NIGHT SKIING**

Skilift Guggenberg, Taisten from 7.30 - 10.00 p.m.

#### **NIGHT SKIING**

on the slope "Haunold/ Baranci", Innichen from 7.00-10.00 p.m.



# 31.12.2023





# 30.01.2024



# 18.-24.03.2024



1) La fiaccolata più lunga delle Alpi1) Die längste Fackelabfahrt der Alpen



31/12/2023

alle ore 18:00 - um 18:00 Uhr Stazione a valle - Talstation - Valley station OLANG 1+2

BIG NEW YEAR'S

EVE PARTY

BENEGE







06.12.



at 5pm Saint Nicholas parade 24.12.



at 5pm Concert of the brass band "Peter Sigmair"

31.12.



at 6pm La Fiaccolata at Gassl

08.12.



at 3pm Owl demonstration



at 5pm Sounds of winter 08.12.



at 3pm Owl demonstration



at 5pm Sounds of winter



at 10pm New Year's eve Party

05.01.





at 5pm Sounds of winter

18.12.



at 3pm Owl demonstration

# Owl demonstrations:

# every monday

on January: at 3pm - 5pm on February: at 4pm - 6pm





# GENERAL INFORMATION

# **RESTAURANTS**

## **OBEROLANG**

#### Jausenstation Oberriedl

Riedl 2

P +39 0474 498 088

### **Hotel Rainegg**

Aue 14

P +39 0474 496 084

#### MITTEROLANG

#### Restaurant Pizzeria Christl

Kerla Straße La

P +39 0474 498 212

# Minigrill Floriani

Peter Sigmayr Platz 8 P+39 0474 498 207

#### Pizzeria Friedheim Restaurant

Hans von Perthaler Straße 10 P+39 0474 831 091

### **GEISELSBERG**

# ALPRÈS Restaurant - Après Ski

Slope Alpen - Prackenweg 6 P+39 371 610 78 88

# Gasthof Bad Bergfall

Bad Bergfall Straße 5 P+39 0474 592 084

#### Restaurant Gassl

Valley station Gassl

P +39 0474 592 087

#### Lorenzi hut

Egger Weg 22

P +39 349 750 55 76

#### Niederegger hut

Egger Weg 18

P +39 0474 592 029

#### Oberegger hut

Egger Weg 21

P +39 347 522 01 22

### Hotel Olangerhof

Prackenweg 27

P+39 0474 496 193

### **Berggasthof Trattes**

Furkelstraße 24

P +39 0474 592 010

# **ALPINE HUTS**

#### Kron Restaurant

Kronplatz 3

P +39 0474 548 414

### Hut Geiselsbergerhütte

Slope Plateau

P+39 348 440 96 45

# ALPRÈS Restaurant - Après Ski

Slope Alpen - Prackenweg 6

P+39 371 610 78 88

#### Hut Lorenzihütte

Egger Weg 22

P +39 349 750 55 76

#### Hut Obereggeralm

Egger Weg 21

P +39 347 522 01 22

#### Hut Niedereggerhütte

Egger Weg 18

P+39 0474 592 029

# **BAR & COFFEE**

### **OBEROLANG**

#### Cafe Pub Pfiff

P +39 349 753 78 78

#### MITTEROLANG

#### Café Bistro Bacher

P +39 0474 496 699

### Colli Lounge

P +39 0474 592 091

#### Bar Krempe

P+39 349 449 40 96

#### Cocktailbar Tolderclub

P+39 348 228 32 27

# SHOPPING

#### PHARMACY

#### Apotheke Engel

Floriani Platz 8

P +39 0474 496 566

#### **GROCERY STORE**

### **Agstner Market Despar Specialities**

Hans von Perthaler Straße 7

P+39 0474 496 511

#### Store Engl

Peter Sigmayr Platz 18

P+39 0474 496 228

# **Butcher Meatery**

Floriani Platz 1

P+39 0474 496 216

### Fruit market Niederegger

Peter Sigmayr Platz 9

P+39 0474 496 628

#### Butcher Pörnbacher

Hans von Perthaler Straße 12

P +39 0474 496 435

### **Bakery Trenker**

Peter Sigmayr Platz 1

P +39 0474 497 324

#### SPORT- & CLOTHING STORE

# **Sport Corones**

Floriani Platz 6

P +39 0474 496 660

#### Shoe store Mutschlechner

Peter Sigmayr Platz 1b

P +39 0474 498 333

### **Sport Sagmeister**

Krempe 1A

P +39 0474 496 535

# **HAIRDRESSER**

### Salon b.you

Geiselsbergerstraße 7

P +39 347 074 37 32

#### Barber Toni

Rodelbahnweg 1b

P+39 366 361 33 32

# **OTHERS**

### Interiors Appenbichler

Dorfstraße 7

P+39 0474 498 361

#### Wood carver Bachmann

Floriani Platz 17

P+39 0474 498 448

### Tree nursery Obojes

Bahnhofstraße 6

P+39 0474 496 184

# Weaving mill & Souvenir Pedevilla

Floriani Platz 15/F

P+39 340 621 36 37

#### Bank Raiffeisenkasse

Bahnhofstraße 2

P+39 0474 496 485

# Cheese Dairy Unterhölzlhof

Greit Weg 2

P+39 0474 496 322





# CAR REPAIR SHOP | TAXI

# Taxi Holzer Josef

Rasen

P+39 348 727 95 09

#### Taxi NON STOP

Mitterolang

P+39 340 238 34 50

#### **Auto Garage Sepp**

Bahnhofstraße 25c

P +39 0474 496 097

#### Gas station Q8

Bahnhofstraße 7

P +39 0474 496 259



# **CHARGING STATIONS ELECTRIC CAR**

#### CHARGING STATION E-BIKE



# SKI RENTAL | SKI SCHOOLS

#### Cima

Floriani Platz 17

P+39 0474 497 190

#### Kronschool

Kron Restaurant - Kronplatz Summit

Peter Sigmayr 13, Mitterolang

P+39 0474 592 091

#### Rent and Go

Gassl 21

P+39 0474 592 111

### Skidepot - Skisalon

Gassl 23

P+39 0474 592 106



# INFORMATION FROM A-Z

### Cable Car Olang 1+2

P +39 0474 592 035

25.11.2023 - 14.04.2024 Sun-Fri: 8 a.m. - 5 p.m. Sat: 8 a.m. - 6 p.m.

#### Dentist

Dr. Geier Joachim St. Ägidius Weg 1, Mitterolang P +39 0474 498 360

#### Emergency

P 112

#### General Doctor

Dr. Großrubatscher Florian Feldweg 2, Niederolang P +39 0474 496 525 P +39 344 261 63 01

Mon, Tue, Fri: 9 a.m. - 11 a.m. Thu: 4-6 p.m.

#### **General Doctor**

Dr. Vieider Martin

Kanonikus-Gamper-Weg 14, Mitterolang P +39 0474 496 550 P +39 347 236 24 67

Mon: 7.30 a.m. - 12 noon & 5 p.m. - 6.30 p.m.

Tue, Thu, Fri: 7.30 a.m. - 12 noon

Wed: 10 a.m. - 12 noon & 4 p.m. - 6.30 p.m.

### Hospital

P+39 0474 581 111

#### Internet

Tourist Info Olang: WiFi

for free with SÜDTIROL GUEST PASS

#### Kids entertainment

Croni World on the top of Kronplatz P +39 0474 592 091 Sun-Fri: 9 a.m.-3.30 p.m.

# Library

Kanonikus-Gamper-Weg 5, Mitterolang P +39 0474 497 112

Mon: 5 p.m. - 8 p.m. Tue: 10 a.m. - 12 noon

Wed & Fri: 10 a.m. - 12 noon & 2.30 p.m. - 5.30 p.m.

Thu: 2.30 p.m. – 5.30 p.m. Sat: 2.30 p.m. – 4.30 p.m.

# Nature Park Visitor Center Fanes-Sennes-Prags

St. Vigil/Enneberg P +39 0474 506 120

# Pet boarding facility

Salla Straße 6 P +39 0474 496 370 P+39 348 605 68 33 info@tierpension.it

### Pharmacy Engel

Floriani Platz 8, Mitterolang P +39 0474 496 566 Mon-Fri: 8 a.m. - 12 noon & 3 p.m. - 7 p.m. Sat: 8.30 a.m. - 12 noon

# Police / Carabinieri

Aue 30, Oberolang P +39 0474 496 145

#### Post office

Kerlastraße 2c, Mitterolang P+39 0474 496 113 Mon-Fri: 8.05 a.m. - 1.35 p.m. Sat: 8.05 a.m. - 12.15 a.m.

#### Taxi Holzer Josef

Rasen P+39 348 727 95 09

#### Taxi NON STOP

Mitterolang P+39 340 238 34 50





# CHRISTMAS MARKETS IN SOUTH TYROL

Olang is a central starting point to reach the surrounding **Christmas markets**. The markets of **Bruneck, Brixen, Toblach, Innichen** or **in the Valley of Antholzertal** invite each visitor to be part of a romantic and magic Advent.

Even better, with the SÜDTIROL GUEST PASS it is possible to reach every market with the means of public transportation for free.

# CHRISTMAS MARKETS: 24.11.2023-06.01.2024

Take a look at all Christmas markets: www.olang.com/christmas







# LIVE THE SUMMER IN OLANG

Relaxing activities or active once? Both are offered in Olang in summer. You can choose between an easy hike to the alpine refuges of Olang and more difficult hikes in the mountains of the UNESCO World Heritage.

Some activities you can do in summer:



Weekly program (SÜDTIROL GUEST PASS)



Family hikes



Kids Area Panorama



Bike tours



Kids World Olang

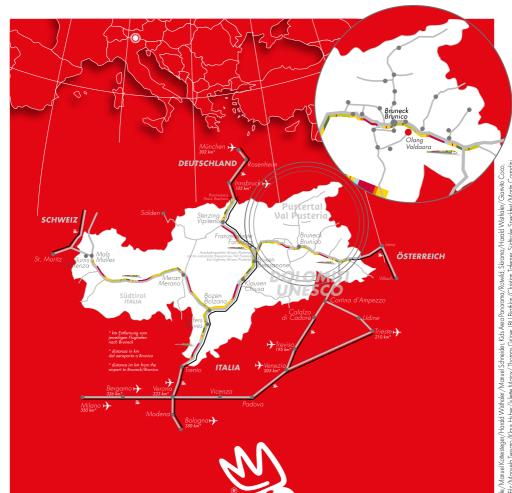














#### TOURIST INFO OLANG

Floriani Platz 19 | I-39030 Olang P +39 0474 496 277 | info@olang.com

olang.com

kronplatz.com

△ AP= artprintplus www.artprint.bz.it Pładoz IV Olarg/RAWAłedo,/Oslar Zingele/Manuel Katesteger/Handd Wähbler/Manuel Schreide; Kds Aea Panoama/Rowld, Skiama,Handa Wishbler/Gianho Coco.
Doloniesi.ghtZoo, IDM Siadird/Marion labgler/M. Katesteger/H. Warhder/Alex Maing/Alex Fliz/Manuel Tessao / Klas. Huber/Julete Mainx/Thomas Grüner, BU Banhar/Christian Telener, Sirdinoler Speckes/Marin Coradnii